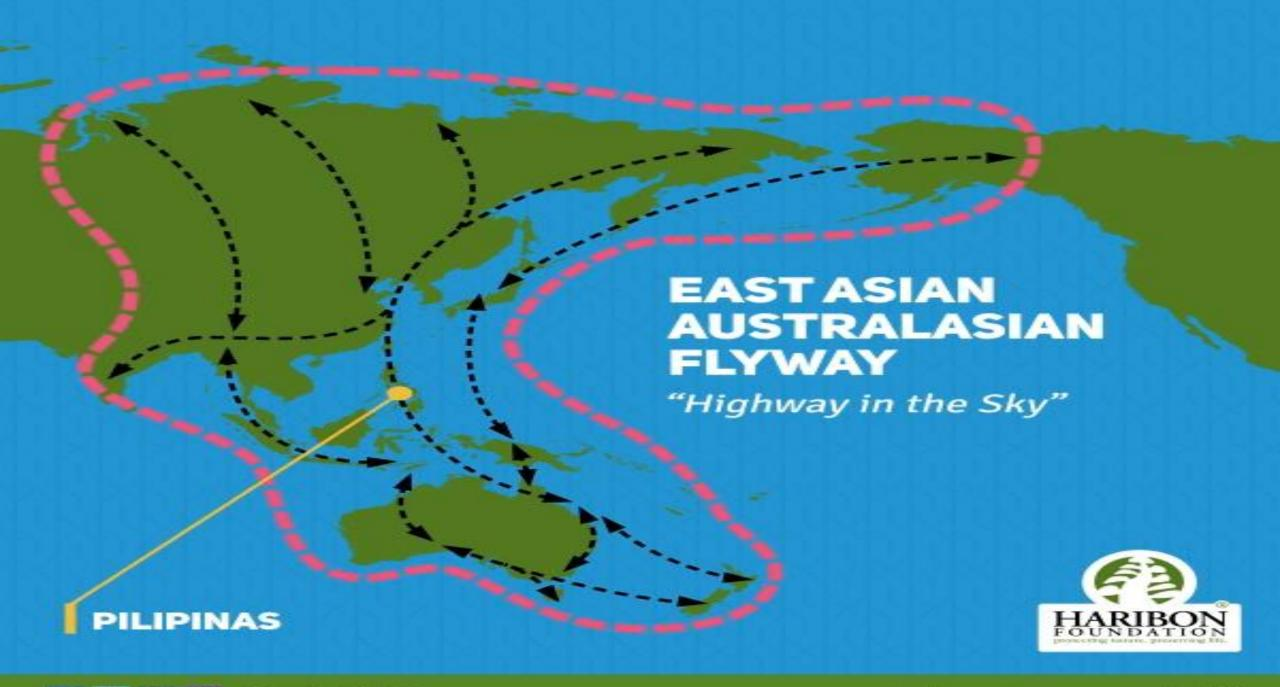
AWC THE MINS JOHOR EXPERIENCE

Presented by Vincent Chow



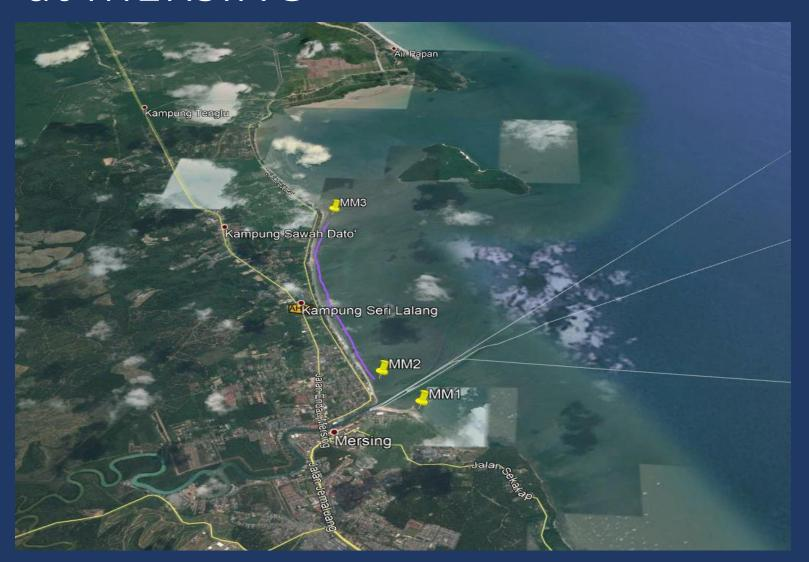






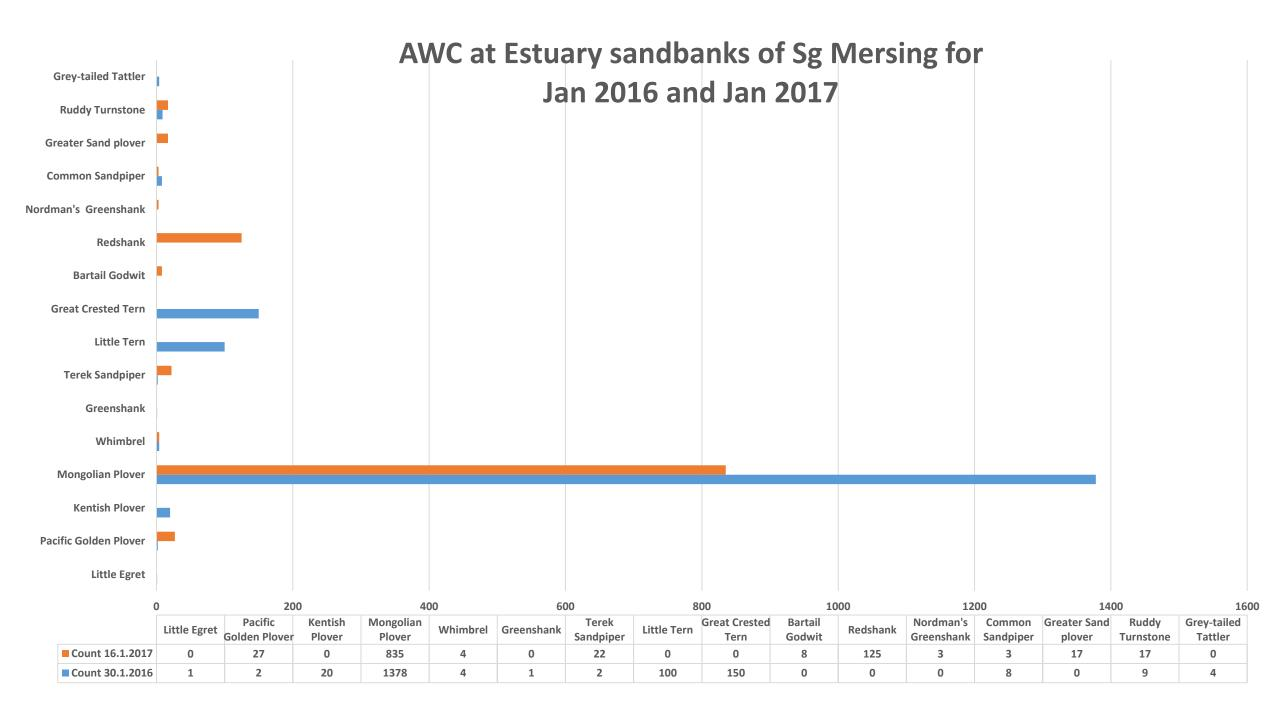



Sites where the surveys were conducted at MERSING



MM1: STRETCH OF BEACH ON THE RIGHT RIGHT OF THE ESTUARY OF SG.
MERSING

MM2-MM3: STRETCH OF THE BEACH LEFT OF THE SG.MERSING






































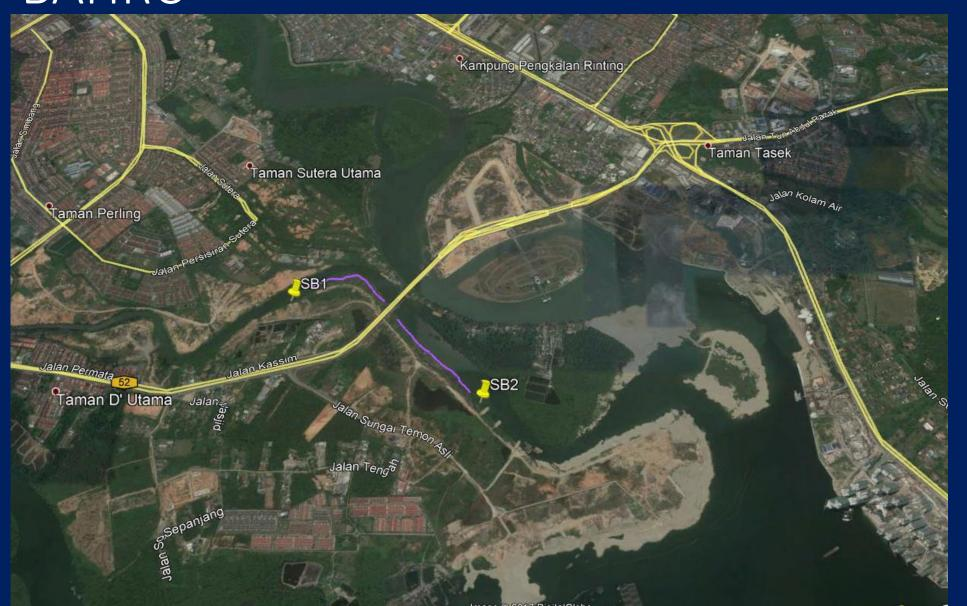
GREAT CRESTED TERN





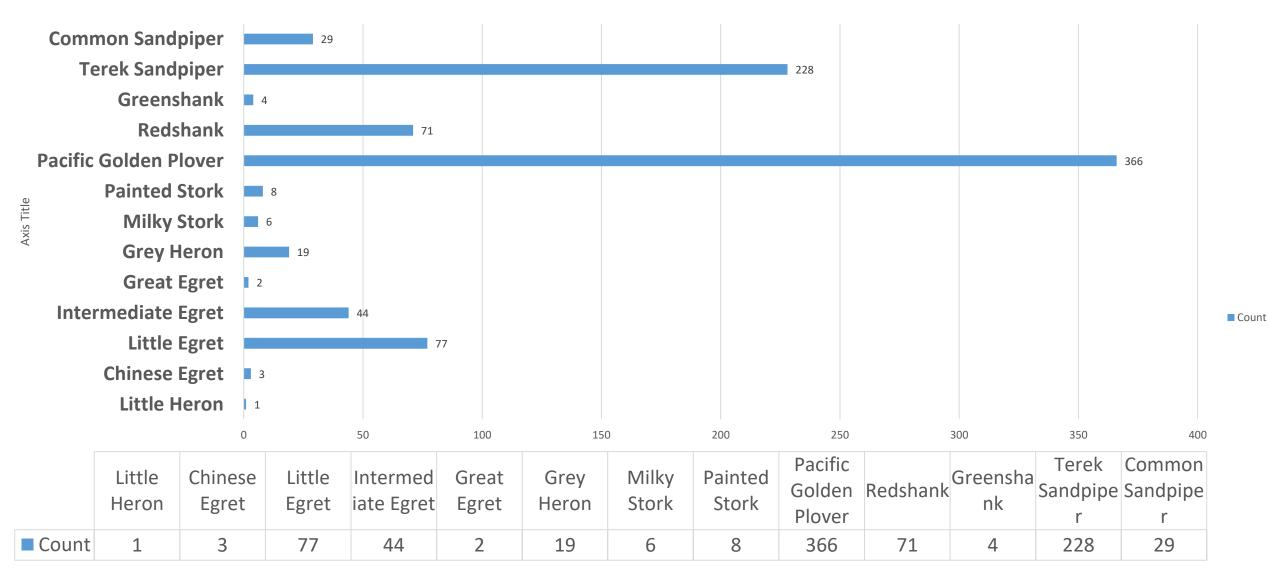


Along the mudflats of Sg. DANGA, JOHOR BAHRU




STETCH OF SB1 TO SB2 ALONG BOTH BANKS OF SG.DANGA

AWC AT SG. DANGA MANGROVE MUDFLATS 30th JAN 2016



Axis Title





MIXED FLOCK AT SG.DANGA MUDFLATS







